
#### **OPTRON**




Jason Pretorius | Business Development Manager: Africa

**7 FEBRUARY 2020** 











#### Sustainable Development of Africa

- No 1. goal of the UN's sustainable development goals for 2030 is focused on ending poverty.
- How do we measure this??




































# **Measuring Secure Land Tenure**

$$Sub-indicator\left(a\right)=\frac{Number\ of\ adults\ with\ legally\ recognized\ documentation}{Total\ Adult\ Population} \ge 100$$

$$Sub-indicator\left(b\right)=\frac{Number\ of\ adults\ who\ perceive\ their\ rights\ to\ land\ as\ secure}{Total\ Adult\ Population}\ge 100$$



https://landportal.org/book/sdgs/142/sdgs-indicator-142

#### What is Land Administration?

- Land administration is a general term for the processes of:
  - land rights' recognition,
  - land use planning,
  - land taxation, and
  - developing accurate land information
- It is central to the effective management of land and, therefore, critical to development in Africa




## What are we dealing with?

- Africa has been subject to conflict, conquest, expropriation and exploitation thus resulting in the many discrepancies that exist today.
- As there is no single definition of 'land' and property rights, it is imperative that land planning activities, take the physical facts of an area into consideration
- Current spatial methods include "mental mapping"
- But how can we improve on these methods?











- Land Surveying
- Remote sensing
- UAV Mapping
- Cartography
- GIS
- GNSS
- Photogrammetry
- Laser Optics
- Geophysics
- Geography




#### **CORS**



- Used to create an accurate GNSS network for vast areas (Country wide)
- Improve overall quality of spatial data in country
- Brings high accuracy (cm level) to everyone
- Lowers overall cost of survey grade accuracies
- Currently installed in Namibia, Botswana, Zimbabwe, Mozambique, Kenya, Uganda, RSA





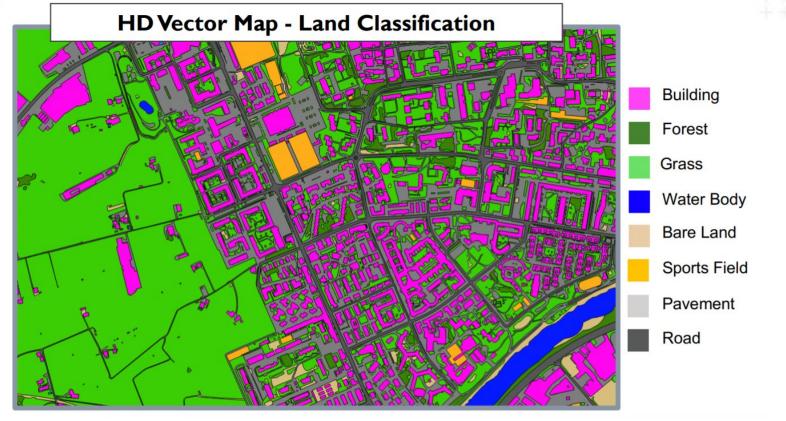
- High accuracy anywhere in the world
- Satellite delivered correction, also available via IP/cellular
- Absolute positioning (PPP)
- No need for a base station
- Available in meter to centimeter level accuracies



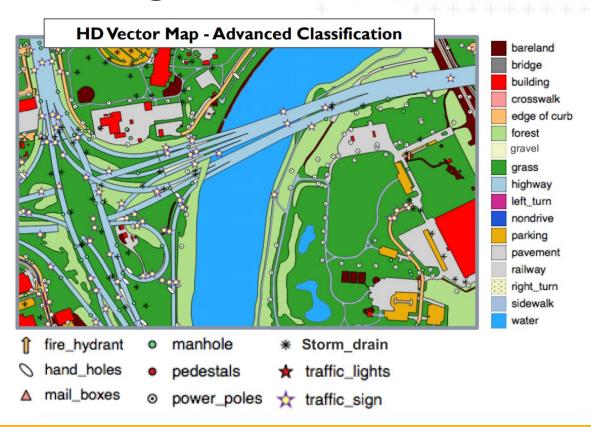
- Real time data
- High resolution
- Cheap Technology
- Repeatable
- Accessible and easy to use




#### **Remote Sensing**



### **Remote Sensing**

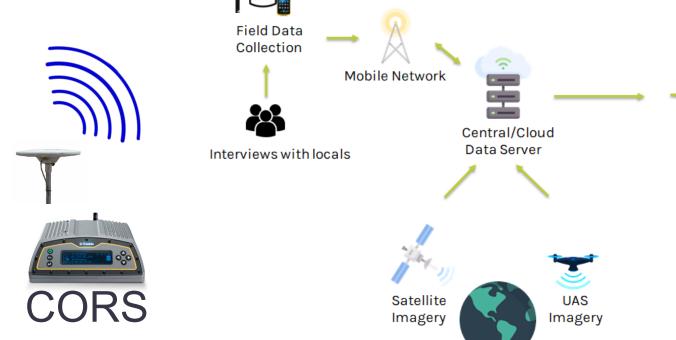







## **OPTRON's Approach**

## **Combined Data Collection Approach**





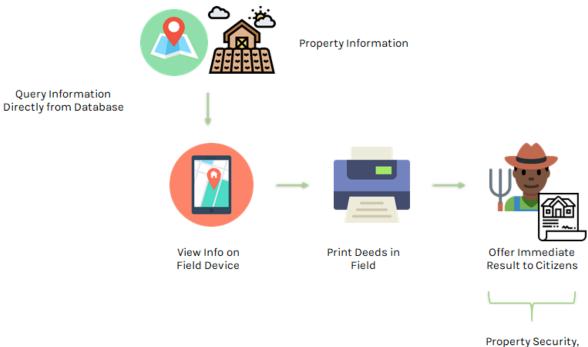
(Target Indicators)

# Data Dissemination




#### **OPTRON**

## **Data Dissemination**



Socio-Economic Development & Poverty Eradication

#### **OPTRON**



Jason Pretorius

Business Development Manager: Africa

jpretorius@optron.com

+27 82 808 2192

